

All legal boundaries and names are as of January 1, 2010. The boundaries shown on this map are for Census Bureau statistical data collection and tabulation purposes only; their depiction and designation for statistical purposes does not constitute a determination of jurisdictional authority or rights of ownership or entitlement. Geographic Vintage: 2010 Census (reference date: January 1, 2010) Data Source: U.S. Census Bureau's MAF/TIGER database (TAB10) Map Created by Geography Division: April 15, 2011

U.S. DEPARTMENT OF COMMERCE Economics and Statistics Administration U.S. Census Bureau

Projection: Albers Equal Area Conic Datum: NAD 83 Spheroid: GRS 80 1st Standard Parallel: 27 36 51 2nd Standard Parallel: 34 43 24 Central Meridian: -100 04 35 Latitude of Projection's Origin: 25 50 13 False Easting: 0 False Northing: 0

## 2010 CENSUS - CENSUS BLOCK MAP: Fannin County, TX

James Butler Bonham Dr	A MAP: Fanni	n county, IX	
1019			1029
1158		1161 David Crocket Tri	
950° Honey Grove (		1162	
	1022	McShan Dr 1031	Daniel Boore Fid

160 Meters The plotted map scale is 1:1047

W 🔶 E

U S C E N S U S B U R E A U

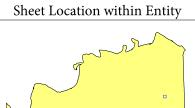
			LE	G	EN	ID					
SYMBOL DESCRIPTIC	<u>DN</u>	<u>SYMBOL</u>				LABEL STYL			LE		
International		☆ ☆	습	☆	☆	☆		CANADA	N .		
Federal American India Reservation	an	* * * * *				*		L'ANSE RESVN 1880			
Off-Reservation Trust Land Hawaiian Home Land	d,	+ +	+	+	÷	+		T1880			
Oklahoma Tribal Statistical Area, Alaska Native Village Statistical Are Tribal Designated Statistical Area	a,	• •	•	•	<b></b>	<b>♦</b>		KAW OTS	A 5690		
American Indian Tribal Subdivision		• •	•		٢	٢		EAGLE NES	ST DIST 200		
State American Indian Reservation								Tama Re	svn 9400		
State Designated Tribal Statistical Area		• •	<b>♦</b>	٠	•	<b>♦</b>		Lumbee S	SDTSA 9815		
Alaska Native Regional Corporation						▼		NANA ANRC 52120			
State (or statistically equivalent entity)								NEW YO	RK 36		
County (or statistically equivalent entity)								MONTGO	/IERY 031		
Minor Civil Division (MCD) <sup>1</sup>			$\bigcirc$	$\bigcirc$	$\bigcirc$	$\bigcirc$		Bristol	town 07485		
Census County Division (CCD), Census Subarea (CSA), Unorganized Territory (UT)			$\bigcirc$	$\bigcirc$	$\bigcirc$	$\bigcirc$		Hanna	CCD 91650		
Consolidated City		00	0	0	0	0		MILFO	ORD 47500		
Incorporated Place <sup>1,2</sup>								Davis	18100		
Census Designated Place (CDP) <sup>2</sup>								Incline Vi	llage 35100		
Census Tract								33.07			
Census Block <sup>3</sup>						_		3012			
DESCRIPTION S	SYMBOL					DI	ESCR	IPTION	SYMBOL		
Interstate						Geographic Offset or Corridor		nic Offset			
U.S. Highway -2		÷	_				iter Bo		n ne ne ne ne ne Pleasant Lake n		
State Highway –	rstate							·			
Other Road –	Russell	St					÷	Marsh, or t/Quarry	Okefenokee Swamp		
Cul-de-sac –	•					Gla	cier		Bering Glacier		
Circle –	0					Mi	litary		-Fort Belvoir		
4WD Trail, Stairway,			-				·	State Park.			
Railroad ⊢	Southen	ern RR			National or State Park, Forest, or Recreation Area			' Yosemite NP			
Pipeline or Power Line		-	-			Air	port		Oxnard Arprt		
Ridge or Fence — · — · —						Sel	ected 1	Mountain Peaks	Mt Shasta		
Property Line –		-									
Perennial Stream		ıg Cr				Isla	nd Na	ime	DEER IS		
Intermittent Stream Piney		Cr				Inset Area		a	Α		

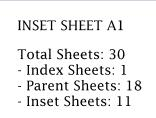
Nonvisible Boundary or Feature Not Elsewhere Classified

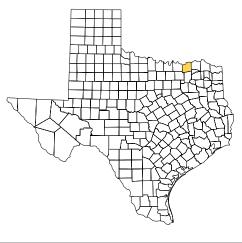
Where state, county, and/or MCD/CCD boundaries coincide, the map shows the boundary symbol for only the highest-ranking of these boundaries. Where American Indian reservation and American Indian tribal subdivision boundaries coincide, the map shows only the American Indian reservation boundaries. Where Oklahoma tribal statistical area boundaries and American Indian tribal subdivision boundaries coincide, the map shows only the Oklahoma tribal statistical area boundaries. 1 A ' ° ' following an MCD name denotes a false MCD. A ' ° ' following a place name indicates that a false MCD exists with the same name and FIPS code as the place; the false MCD label is not shown.

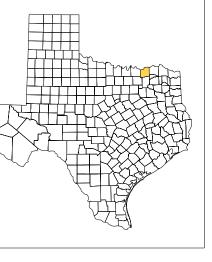
Outside Subject Area

- 2 Place label color correlates to the place fill color.
- 3 A '\*' following a block number indicates that the block number is repeated elsewhere in the block.









NAME: Fannin County (147) ENTITY TYPE: County or statistically equivalent entity

ST: Texas (48)

