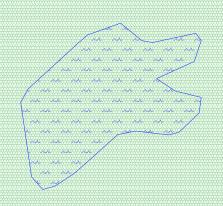


Geographic Vintage: 2010 Census (reference date: January 1, 2010) Data Source: U.S. Census Bureau's MAF/TIGER database (TAB10) Map Created by Geography Division: April 15, 2011 U.S. DEPARTMENT OF COMMERCE Economics and Statistics Administration U.S. Census Bureau 2nd Standard Parallel: 34 43 24 Central Meridian: -100 04 35 Latitude of Projection's Origin: 25 50 13 False Easting: 0 False Northing: 0

## 2010 CENSUS - CENSUS BLOCK MAP: Lamar County, TX



	LEGEND	
SYMBOL DESCRIPTION	<u>SYMBOL</u>	LABEL STYLE
International		CANADA
Federal American Indian Reservation	$\Rightarrow \Rightarrow \Rightarrow \Rightarrow \Rightarrow \Rightarrow$	L'ANSE RESVN 1880
Off-Reservation Trust Land, Hawaiian Home Land	* * * * * *	T1880
Oklahoma Tribal Statistical Area, Alaska Native Village Statistical Area, Tribal Designated Statistical Area	<b>* * * * * *</b>	KAW OTSA 5690
American Indian Tribal Subdivision		EAGLE NEST DIST 200
State American Indian Reservation		Tama Resvn 9400
State Designated Tribal Statistical Area	• • • • • •	Lumbee SDTSA 9815
Alaska Native Regional Corporation	<b>V A V A V A V</b>	NANA ANRC 52120
State (or statistically equivalent entity)		NEW YORK 36
County (or statistically equivalent entity)		MONTGOMERY 031
Minor Civil Division (MCD) <sup>1</sup>	000000	Bristol town 07485
Census County Division (CCD), Census Subarea (CSA), Unorganized Territory (UT)	000000	Hanna CCD 91650
Consolidated City	000000	MILFORD 47500
Incorporated Place <sup>1,2</sup>		Davis 18100
Census Designated Place (CDP) <sup>2</sup>		Incline Village 35100
Census Tract		33.07
Census Block <sup>3</sup>		3012
DESCRIPTION SYMB		<u>SCRIPTION SYMBOL</u>
Interstate -3-	Geo	graphic Offset
U.S. Highway <u>2</u>		μπατατά
State Highway — (4)-		
Other Road Ri		mp, Marsh, or vel Pit/Quarry
Cul-de-sac ——•	Glad	cier
Circle ——•	Mili	itary
4WD Trail, Stairway, Alley, Walkway, or Ferry		
	where DD	onal or State Park, st, or Recreation Area

- Railroad Pipeline or Power Line
- Ridge or Fence
- Property Lin
- Perennial Stream
- Piney Cr\_\_\_\_\_ Intermittent Stream
- Nonvisible Boundary or Feature Not Elsewhere Classified
- Where state, county, and/or MCD/CCD boundaries coincide, the map shows the boundary symbol for only the highest-ranking of these boundaries. Where American Indian reservation and American Indian tribal subdivision boundaries coincide, the map shows only the American Indian reservation boundaries. Where Oklahoma tribal statistical area boundaries and American Indian tribal subdivision boundaries coincide, the map shows only the Oklahoma tribal statistical area boundaries. 1 A ' ° ' following an MCD name denotes a false MCD. A ' ° ' following a place name indicates that a false MCD exists with the same name and FIPS code as the place; the false MCD label is not shown.

DEER IS

A

Selected Mountain Peaks

sland Name

Inset Area

Outside Subject Area

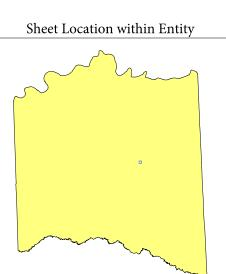
\_ · \_ · \_ · \_ · \_

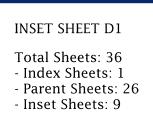
\_ \_ \_ \_ \_ \_ \_ \_ \_ \_

Tumbling Cr

- 2 Place label color correlates to the place fill color.
- 3 A '\*' following a block number indicates that the block number is repeated elsewhere in the block.

Location of County within State





NAME: Lamar County (277) ENTITY TYPE: County or statistically equivalent entity ST: Texas (48)

ΥĤ