

LEGEND			
SYMBOL DESCRIPTION	<u>SYMBOL</u>	LABEL STYLE	
Federal American Indian Reservation	* * * * * *	L'ANSE RES 1880	
Off-Reservation Trust Land, Hawaiian Home Land	* * * * * *	T1880	
Oklahoma Tribal Statistical Area, Alaska Native Village Statistical Area, Tribal Designated Statistical Area	* * * * * *	KAW OTSA 5340	
American Indian Tribal Subdivision		EAGLE NEST DIST 200	
State American Indian Reservation		Tama Res 4125	
State Designated Tribal Statistical Area	$\bullet \bullet \bullet \bullet \bullet \bullet$	Lumbee STSA 9815	
Alaska Native Regional Corporation		NANA ANRC 52120	
State (or statistically equivalent entity)		NEW YORK 36	
County (or statistically equivalent entity)		ERIE 029	
Minor Civil Division (MCD) ¹	000000	Bristol town 07485	
Census County Division (CCD), Census Subarea (CSA), Unorganized Territory (UT)	000000	Jemez CCD 91650	
Consolidated City	000000	MILFORD 47500	
Incorporated Place ^{1,2}		Davis 18100	
Census Designated Place (CDP) ²		Incline Village 35100	
Voting District (VTD)	0 0 0 0 0 0	100015	
State Legislative District - Upper (Senate)		SLDU 14	
State Legislative District - Lower (House)		SLDL 26	
Census Tract		33.07	
Census Block ³		3012	
DESCRIPTION SYMBO		CRIPTION SYMBOL	
Interstate	Geogra or Cor	aphic Offset ridor	
U.S. Highway	Water	Body	

State Highway

Other Road

Cul-de-sac

4WD Trail, Stairway, Alley, Walkway, or Ferry

Circle

Raiload

Pipeline or Power Line

Ridge or Fence

Property Line

Perennial Stream

Intermittent Stream Nonvisible Boundary or Feature Not

Elsewhere Classified

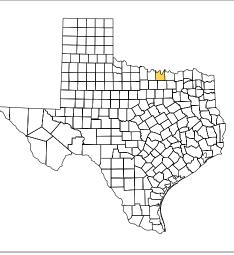
MBOL

	Maton Doda	⁷ Pleasant Lake
	Water Body	~ Pieusuni Luxe
(4) Marsh Ln	Swamp, Marsh, or Gravel Pit/Quarry	Okefenokee Swamp
0	Glacier	A Bering Clacier A
o	Military	Fort Belvoir
Southern RR	National or State Park, Forest, or Recreation Area	· Yosemite NP ·
	Airport	Oxnard Arprt
	Selected Mountain Peaks	Mt Baker
Tumbling Cr	Inset Area	A
Piney Cr	Outside Subject Area	

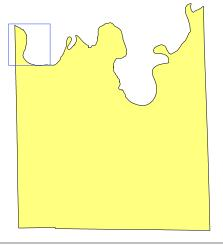
Where state, county, and/or MCD/CCD boundaries coincide, the map shows the boundary symbol for only the highest-ranking of these boundaries. Where American Indian reservation and American Indian tribal subdivision boundaries coincide, the map shows only the American Indian reservation boundaries. Where Oklahoma tribal statistical area boundaries and American Indian tribal subdivision boundaries coincide, the map shows only the Oklahoma tribal statistical area boundaries.

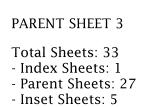
- 1 A ' ° ' following an MCD name denotes a false MCD. A ' ° ' following a place name indicates that a false MCD exists with the same name and FIPS code as the place; the false MCD label is not shown. 2 Place label color correlates to the place fill color.
- 3 A '*' following a block number indicates that the block number is repeated elsewhere in the block.

Location of County within State



Sheet Location within Entity





Muenster CCD 92680

Key to Sheets

4

8 9

COOKE 097 20018

SLDL SLDU

68

NAME: Cooke County (097) ENTITY TYPE: County or statistically equivalent entity ST: Texas (48)

> 2010 PL BLOCK MAP (PARENT) 201048097003