

Geographic Vintage: 2010 Census (reference date: January 1, 2010) Data Source: U.S. Census Bureau's MAF/TIGER database (TAB10ST48) Map Created by Geography Division: December 14, 2010

U.S. DEPARTMENT OF COMMERCE Economics and Statistics Administration U.S. Census Bureau

The plotted map scale is 1:22000

U S C E N S U S B U R E A U

STMDOL DESCRIPTION	N	51	IVII	50	Ľ			LADEL SI	_
Federal American Indian Reservation	1	\$	☆	☆	☆	☆	☆	L'ANS	
Off-Reservation Trust Land, Hawaiian Home Land		+	+	+	+	+	+	T1880	
Oklahoma Tribal Statistical Area, Alaska Native Village Statistical Area, Tribal Designated Statistical Area		♦		♦	♦	•		KAW OT	-0
American Indian Tribal Subdivision		٠	٢				٢	EAGLE N	E
State American Indian Reservation			/					Tama R	e
State Designated Tribal Statistical Area		٠	•	•	٠	•	•	Lumbee	•
Alaska Native Regional Corporation		▼		▼ 4	▲ ▼	′▲	▼	NANA	
State (or statistically equivalent entity)			[]	/		/	/	NEW YO	2
County (or statistically equivalent entity)								ERIE 029	
Minor Civil Division (MCD) ¹		\bigcirc	٥	\bigcirc	٢	\bigcirc	\bigcirc	Bristo	
Census County Division (CCD), Census Subarea (CSA), Unorganized Territory (UT)		\bigcirc	\bigcirc	\bigcirc	٢	\bigcirc	\bigcirc	Jemez	,
Consolidated City		0	0	0	0	0	0	MILF	ų (
Incorporated Place ^{1,2}								Davis)
Census Designated Place (CDP) ²								Incline V	Ţ
Voting District (VTD)		•	0	0	0	0	0	1000	1
State Legislative District - Upper (Senate)								SLDU 14	
State Legislative District - Lower (House)		▼	▲	▼ 4	▲ ▼	′▲	▼	SLDL 26	
Census Tract								33.07	7
Census Block ³								3012	
DESCRIPTION SY	MBOL						D	ESCRIPTION	
Interstate —	3			-				eographic Offset Corridor	
U.S. Highway —	2			-			W	vater Body	
State Highway —	-(4)						Sv	vamp, Marsh, or	
Other Road —	Marsh	Ln	-					ravel Pit/Quarry	
Cul-de-sac —	•						G	lacier	
Circle —	0						М	lilitary	
4WD Trail, Stairway,									
Alley, Walkway, or Ferry	Souther	_					Na	ational or State Park,	

LEGEND

<u>SYMBOL</u>

SYMBOL DESCRIPTION

Pipeline or Power Line

Property Line

Perennial Stream

Intermittent Stream

Nonvisible Boundary or Feature Not Elsewhere Classified LABEL STYLE

L'ANSE RES 1880 * * * * * * OTSA 5340 NEST DIST 200 Res 4125 e STSA 9815 A ANRC 52120 YORK 36 l town 07485 z CCD 91650 FORD 47500 s 18100 Village 35100)15 <u>SYMBOL</u>

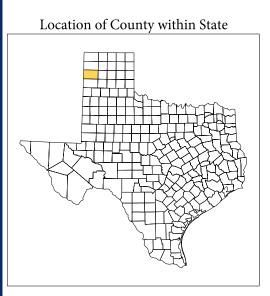


Where state, county, and/or MCD/CCD boundaries coincide, the map shows the boundary symbol for only the highest-ranking of these boundaries. Where American Indian reservation and American Indian tribal subdivision boundaries coincide, the map shows only the American Indian reservation boundaries. Where Oklahoma tribal statistical area boundaries and American Indian tribal subdivision boundaries coincide, the map shows only the Oklahoma tribal statistical area boundaries.

Tumbling Cr

Piney Cr

- 1 A ' ° ' following an MCD name denotes a false MCD. A ' ° ' following a place name indicates that a false MCD exists with the same name and FIPS code as the place; the false MCD label is not shown. 2 Place label color correlates to the place fill color.
- 3 A '*' following a block number indicates that the block number is repeated elsewhere in the block.

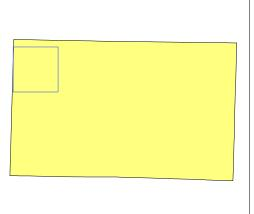


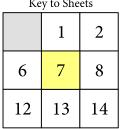
NAME: Oldham County (359)

ST: Texas (48)

ENTITY TYPE: County or statistically equivalent entity

Sheet Location within Entity





- Index Sheets: 1 - Parent Sheets: 23 - Inset Sheets: 2

2010 PL BLOCK MAP (PARENT) 201048359007